OFFICIAL NOTICE

FEDERAL FISCAL YEAR 2023-2027 REGIONAL TRANSPORTATION IMPROVEMENT PROGRAM AMENDMENT NO. 3

PUBLIC COMMENT/PARTICIPATION NOTICE

The Regional Transportation Commission of Washoe County (RTC), the Metropolitan Planning Organization (MPO) for the Reno/Sparks urbanized area, pursuant to federal law (23 USC 134), hereby provides the residents of this metropolitan area an opportunity to review and comment on Amendment No. 3 to the Federal Fiscal Year (FFY) 2023-2027 Regional Transportation Improvement Program (RTIP).

The FFY 2023-2027 RTIP is a five-year program of major state highway, regional road, transit, bicycle, and pedestrian projects for Washoe County. The RTIP represents a prioritized program directed at meeting Washoe County's growing transportation needs while improving the region's air quality, transportation efficiency, safety and mobility. The RTIP is required by federal regulation and serves as a useful tool in planning and programming transportation system improvements.

Amendment No. 3 is required to add and change projects. The amendment includes the addition of two studies, led by the Nevada Department of Transportation (NDOT), that will investigate the feasibility of extending transportation routes to the east of the Reno-Sparks region. The amended projects, also led by NDOT, involve various phases of work for three projects in the region. Further details of these changes are noted below and can be viewed in the attached project listing.

An air quality analysis for the proposed amendment was not required as the added and amended projects are either exempt from transportation conformity requirements or have already complied with this requirement and the associated amendment does not involve a change to the project scope.

A complete list of the projects included within this amendment, as well as a brief description of the changes to each project, are as follows:

- Tahoe Pyramid Trail East Feasibility Study new project to determine appropriate alignment of final segments of the Tahoe Pyramid Trail
- South Meadows Connector Alignment Study and PEL new project to perform environmental work and investigate potential alignments for an extension of South Meadows Parkway to the east
- I-580 Bowers to Mount Rose Highway Preservation amendment to project that increases total project funding, changes mix of funding (addition of federal funds), and moves construction back one year
- SR 659, N. McCarran Intersection Improvements amendment to project that decreases project cost and changes project limits
- I-80 East, WA Final Design amendment to project that moves project back and adds funding for the design phase

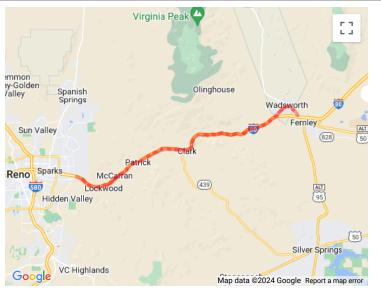
Copies of Amendment No. 3 to the FFY 2023-2027 RTIP are available for viewing and comment on the RTC website (<u>www.rtcwashoe.com</u>) starting on Wednesday, May 29, 2024, and ending on Tuesday, June 18, 2024. A public hearing will be held by the RTC Board on Friday, June 21, 2024, following the public comment period. Any comments received will be forwarded to the RTC Board. Interested parties can send comments on the proposed amendment during the public review period to the following address by mail, telephone, facsimile, or electronically:

RTC Planning Offices 1105 Terminal Way, Suite 211, Reno, NV 89502 775.348.0480 775.348.0450 FAX gdollarhide@rtcwashoe.com

ALL Transportation Improvement Program, 23-04-RTC Washoe Amendment 2023-2027

State TIP ID XS20240015 MPO/TIP RTC Washoe 23-04 Local ID Total Cost \$351,000 LYON, WASHOE Lead Agency Nevada DOT Contact REBECCA KAPULER 775-888-7120 NDOT District 2 County TCM Project Type Studies Air Quality Exempt No ConstructionN/A Project Name Tahoe Pyramid Trail East Feasibility Study (TAP) Project At From VISTA BLVD To FERNLEY of Distance (mile) 26 Begin: 20 End: 46 Limits A feasibility study will be completed to identify an alternative transportation and infrastructure route to complete the last segments of the Tahoe Pyramid Trail, connecting Sparks to TRIC, Wadsworth and Scope Fernley.

Phase	Fund Source	Prior	FY2023	FY2024	FY2025	FY2026	FY2027	Future	Total
OTHER	Local Fund	-	-	\$19,000	-	-	-	-	\$19,000
OTHER	TAP FLEX STBG	-	-	\$332,000	-	-	-	-	\$332,000
	Total Other	-	-	\$351,000	-	-	-	-	\$351,000
	Total Programmed	-	-	\$351,000	-	-	-	-	\$351,000



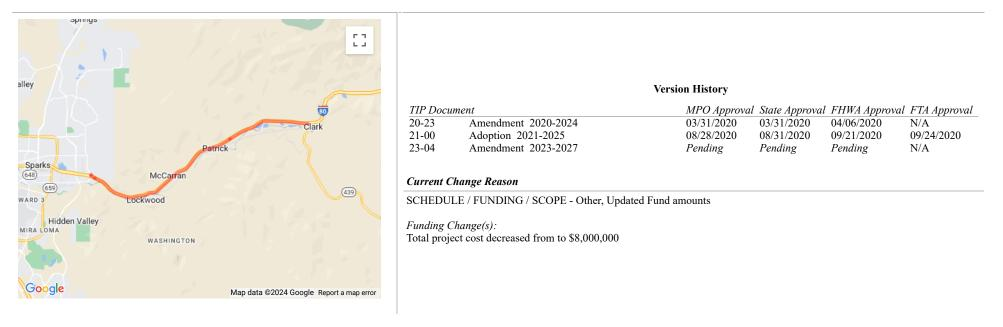
State 1		
Siale Approval	FHWA Approval	FTA Approval
Pending	Pending	N/A
-	11	11 11

Current Change Reason

SCHEDULE / FUNDING / SCOPE - New Project

	y Nevada DOT	Contact	RTC Washoe 23- CHRISTOPHER Non-Exempt	• •	888-7720				Local ID NDOT TCM	District 2 Yes	Total Cost \$8,000,000 County WASHOE ConstructionN/A	
5 71	ne I80 East, WA - Final Design At From Vista Blvd To USA Par	2 1	1	8 Begin: 19.6	57 End: 32.75				100	105	ConstructionTVA	
Scope	PRELIMINARY ENGINEERIN	IG - WIDEN	TO THREE LA	NES EACH I	DIRECTION							
Phase	Fund Source			Prior	FY2023	FY2024	FY2025	FY2026	FY2027	Future		Total
DE	State Con Tax							\$8,000,000)			\$8 000 000

PE	State Gas Tax	-	-	-	-	\$8,000,000	-	-	\$8,000,000
	Total Preliminary Engineering	-	-	-	-	\$8,000,000	-	-	\$8,000,000
	Total Programmed	-	-	-	-	\$8,000,000	-	-	\$8,000,000



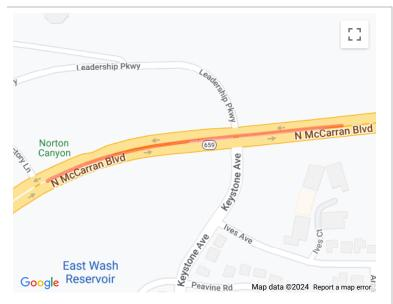
State TIP ID WA20220001	MPO/TIP	RTC Washoe 23-04	Local ID		Total Cost	\$3,362,000
Lead Agency Nevada DOT	Contact	Brian Deal 775-888-7654	NDOT	District 2	County	WASHOE
Project Type Interchange/Intersection	Air Quality	Exempt	TCM	No	Construction	n2024 start
Project Name SP 650 N McCorren Intersection Improvements						

Project Name SR 659, N. McCarran Intersection Improvements

Project Limits At From WA MP 9.321 To WA MP 9.615 of Distance (mile) 0.3 Begin: 9.32 End: 9.62

Scope INTERSECTION AND SAFETY IMPROVEMENTS

Phase	Fund Source	Prior	FY2023	FY2024	FY2025	FY2026	FY2027	Future	Total
PE	State Gas Tax	-	\$207,000	-	-	-	-	-	\$207,000
	Total Preliminary Engineering	-	\$207,000	-	-	-	-	-	\$207,000
ROW	State Gas Tax	-	-	\$5,000	-	-	-	-	\$5,000
	Total Right of Way	-	-	\$5,000	-	-	-	-	\$5,000
CON	Local Fuel Tax - RTCWA	-	-	\$700,000	-	-	-	-	\$700,000
CON	State Gas Tax	-	-	\$2,450,000	-	-	-	-	\$2,450,000
	Total Construction	-	-	\$3,150,000	-	-	-	-	\$3,150,000
	Total Programmed	-	\$207,000	\$3,155,000	-	-	-	-	\$3,362,000



TIP Docur	nent	MPO Approval	State Approval	FHWA Approval	FTA Approval
21-07	Amendment 2021-2025	05/20/2022	05/27/2022	05/31/2022	05/27/2022
21-92	Amendment 2021-2025	01/20/2023	02/28/2023	N/A	N/A
23-00	Adoption 2023-2027	08/18/2023	08/22/2023	08/30/2023	08/29/2023
23-04	Amendment 2023-2027	Pending	Pending	Pending	N/A

Version History

Current Change Reason

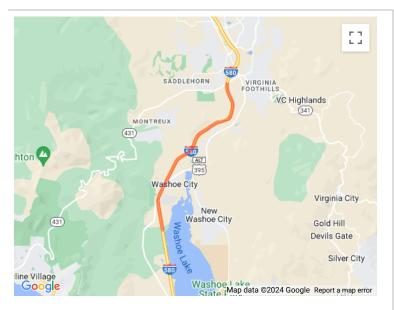
SCHEDULE / FUNDING / SCOPE - Significant change in the design or scope of any project identified in the STIP/RTIP.

Funding Change(s):

Total project cost decreased from \$3,446,000 to \$3,362,000

Lead Agen	D WA20220019 cy Nevada DOT pe Preservation	MPO/TIP RTC Washoe 23- Contact SHAWN PATER Air Quality Exempt		38-7655				<i>cal ID</i> DOT Distr IM No	ict 2	Total Cost\$24,500,000CountyWASHOEConstruction2025 start	
Project Na	me I 580 Bowers to Mount	Rose Highway- Preservation					'			1	
Project Limits	At From WA MP 5.4 To	o WA MP 14.95 of Distance (mile) 9.59	Begin: 5.36	End: 14.95							
Scope	Mill and fill w/ OG, pro	ofile grind concrete sections									
Phase	Fund Source		Prior	FY2023	FY2024	FY2025	FY2026	FY2027	Future		Total
PE	State Gas Tax		-	\$300,000	-	-	-	-	-		\$300,000
		Total Preliminary Engineering	-	\$300,000	-	-	-	-	-		\$300,000

		Total Preliminary Engineering	-	\$300,000	-	-	-	-	-	\$300,000
CON	NHPP		-	-	-	\$17,242,500	-	-	-	\$17,242,500
CON	STBG State-Wide		-	-	-	\$5,747,500	-	-	-	\$5,747,500
CON	State Match - Nv		-	-	-	\$1,210,000	-	-	-	\$1,210,000
		Total Construction	-	-	-	\$24,200,000	-	-	-	\$24,200,000
		Total Programmed	-	\$300,000	-	\$24,200,000	-	-	-	\$24,500,000



	Versio	on History			
TIP Docume	ent	MPO Approval	State Approval	FHWA Approval	FTA Approval
21-91	Amendment 2021-2025	09/16/2022	11/10/2022	11/30/2022	11/10/2022
21-97	Amendment 2021-2025	05/04/2023	05/11/2023	N/A	N/A
23-00	Adoption 2023-2027	08/18/2023	08/22/2023	08/30/2023	08/29/2023
23-04	Amendment 2023-2027	Pending	Pending	Pending	N/A

Current Change Reason

SCHEDULE / FUNDING / SCOPE - Other, Federalized Funds

Funding Change(s): Total project cost increased from \$21,903,000 to \$24,500,000

Lead Agenc	t Type Studies Air Quality Exempi t Name South Meadows Connector - Alignment Study and F t At At Alignment study and Project Environmental Linkage			4 KUHN 775-	888-7720				Local ID NDOT TCM	District 2 No	Total Cost \$2,700,000 County WASHOE ConstructionN/A	
5 51		1						1				
Project Limits	At At	-										
Scope	Alignment study and Project	Environmenta	l Linkage (PEL)									
Phase	Fund Source			Prior	FY2023	FY2024	FY2025	FY2026	FY2027	Future		Total
PE	State Gas Tax			-	-	-	\$2,700,000	-	-	-		\$2,700,000
		Total Prelimin	ary Engineering	-	-	-	\$2,700,000	-	-	-		\$2,700,000
		Tot	al Programmed	-	-	-	\$2,700,000	-	-	-		\$2,700,000

*Map Has Not Been Mark			Version History			
	TIP Docu	ment	MPO Approv	al State Appro	val FHWA Appro	oval FTA Approval
	23-04	Amendment 2023-2027	Pending	Pending	Pending	N/A
	Current C	hange Reason				
	SCHEDU	LE / FUNDING / SCOPE - New Project				
Not Location Specific						